
San Juan de La Rambla



Historical background

The track follows an old Royal Road (Camino Real), which made communications along the coast easier, as well as the transport of sugarcane to the sugar mills and of the final product to the ports of Garachico and Puerto de la Orotava.

Administrative protections

Protected site of Los Campeches, Tigaiga y Ruiz.

Natural features

Barranco de Ruiz. Flora: masses of Canary Islands tamarisks (Tamarix Canariensis).

Historical heritage Chapel of El Rosario. Traditional houses. The path starts at the seaside area of Las Aguas ①, to the right of the swimming pool along an unpaved path which borders the cliff, forming a sort of prolonged balcony to the sea. From the beginning, the track goes along stone walls on the right and goes through a mass of canes, cactus and tamarisks and "tarajales" which at some points constitute a real natural barrier preventing you from actually seeing the Atlantic.



As you go on, the track gradually separates from the cliff and you start to see the terraced fields planted with banana trees on both sides. Here a recently renovated area begins, which uses the local pebbles as a decoration, as well as flow er stands with local species, wooden


banisters and handrails, old drain pipes, etc. The track leads towards El Rosario area, with its traditional buildings and hermitage, of rectangular plan and stone bell gable. You get to a natural balcony from which you can admire and appreciate a beautiful view of the coast and the mountains (Risco de la Grieta...) ending



at Barranco Ruiz, between the town limits of San Juan de la Rambla and Los Realejos. When you are about to finish, you have the view of the mouth of the ravine where banana plantations combine with abandoned fields, and among these the Royal Road goes on towards Rambla de Castro.

You may, if you wish, get to the Recreational Area of Barranco Ruiz, on the side of the C-820, along a cobbled path which starts at about 370m to the left of the hermitage **2**.







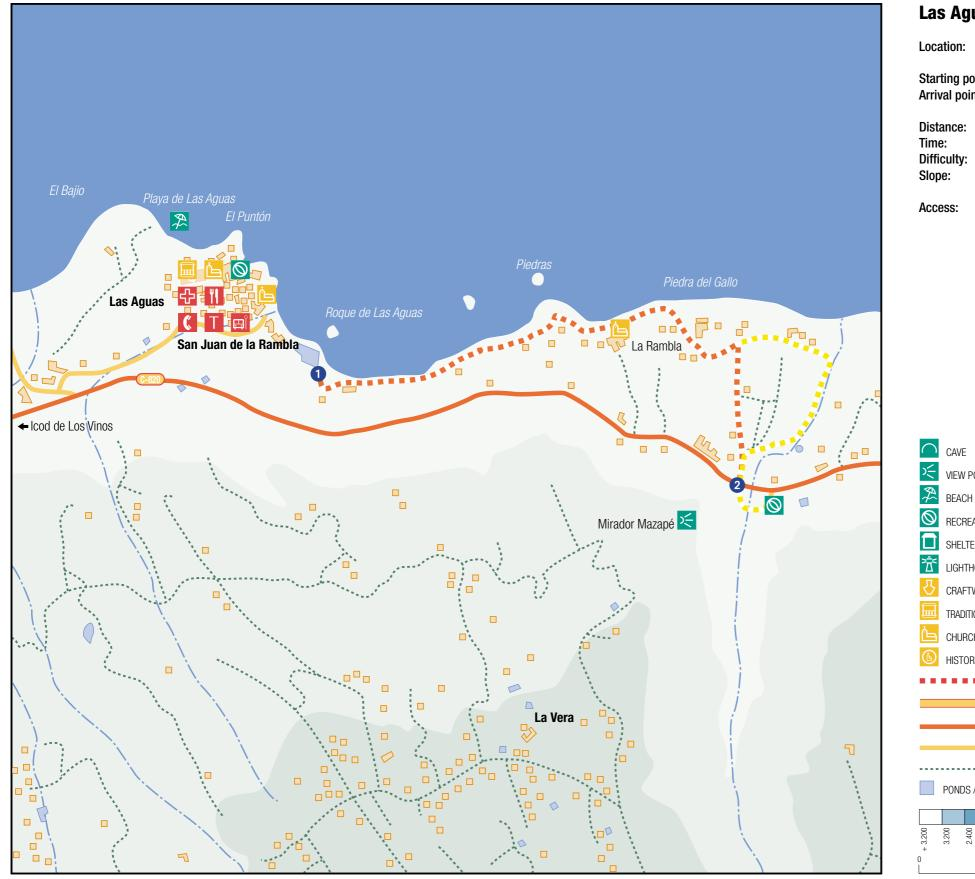
Las Aguas El Rosario

Remember, you walk under your own responsibility.

Useful telephone numbers

Island Tourist Information Centre S. Juan de La Rambla Local Police Red Cross City/Highway Police TITSA (Bus company)





Las Aguas / El Rosario

Starting point: Arrival point: Distance: Time: Difficulty: Slope:	Las Agu El Rosa Barrano 1,6 Km 1 h. 30 Low	Borough of San Juan de la Rambla Las Aguas 1 El Rosario o Zona Recreativa Barranco Ruiz 2 I,6 Km. approx. I h. 30 min. Low 100 mts. approx.	
Access:	TITSA bus routes		
 CAVE VIEW POINT BEACH RECREATION ARI SHELTER LIGHTHOUSE CRAFTWORK TRADITIONAL ARC CHURCH HISTORIC CENTE 	HITECTURE	▲ ● <	TOWNHALL HEALTH CENTRE BUS STOP PETROL STATION INFORMATION WATER RESTAURANT TAXIS TELEPHONE
			Motorway Main Road
			ROAD
PONDS / POOLS			TRACK - PATH HOUSE

.600

250

.200 800 600

500 M.

400 200